



CORPORATE DIRECTORY

NON EXECUTIVE CHAIRMAN Terry Streeter

MANAGING DIRECTOR Shane Sadleir

COMMERCIAL DIRECTOR
Ralph Winter

NON EXECUTIVE DIRECTOR Adrian Larking

COMPANY SECRETARY
Ralph Winter

ASX: MOH

CORPORATE ADDRESS

1/22 RAILWAY RD SUBIACO 6008

T 0411 704 498 0435 336 538

E admin@mohoresources.com.au

W www.mohoresources.com.au

AUGER ASSAYS INCREASE GOLD PROSPECTIVITY AT BURRACOPPIN

Encouraging auger assays received for Moho's Burracoppin Gold Project, located 22 km west of Edna May gold mine in WA:

- Second >25ppb gold auger soil anomaly ("Golden Hind prospect") identified ~5km to south and along strike from Crossroads anomaly;
- Golden Hind anomaly is 0.10 km wide x 1.0 km long, and open to north and west;
- Crossroads auger soil gold anomaly confirmed;
- Preliminary field assessment indicates regolith is largely residual - auger soil anomalies are potentially indicative of bedrock mineralisation;
- Program of Works approved to extend current auger coverage north and west of Crossroads gold anomaly.

Next Steps:

- Aircore drilling to test Crossroads anomaly for bedrock gold mineralisation (Q4 2019 – Q1 2020);
- Auger drilling north and west of Crossroads gold anomaly (Q4 2019);
- Review surface soil sampling orientation results and undertake follow-up soil sampling (Nov 2019);
- Review roadside soil sampling results in E70/5154 (Nov 2019);
- Gravity survey across recently granted E70/5154 (Nov 2019);
- Aeromagnetic survey over E70/5154 and part of E70/4688 (Nov 2019).

"The latest exploration results are very encouraging for Moho. The planned aircore drill program to test the highly anomalous Crossroads prospect for bedrock gold mineralisation has the potential to significantly advance our Burracoppin project."

Mr Shane Sadleir, Moho Managing Director



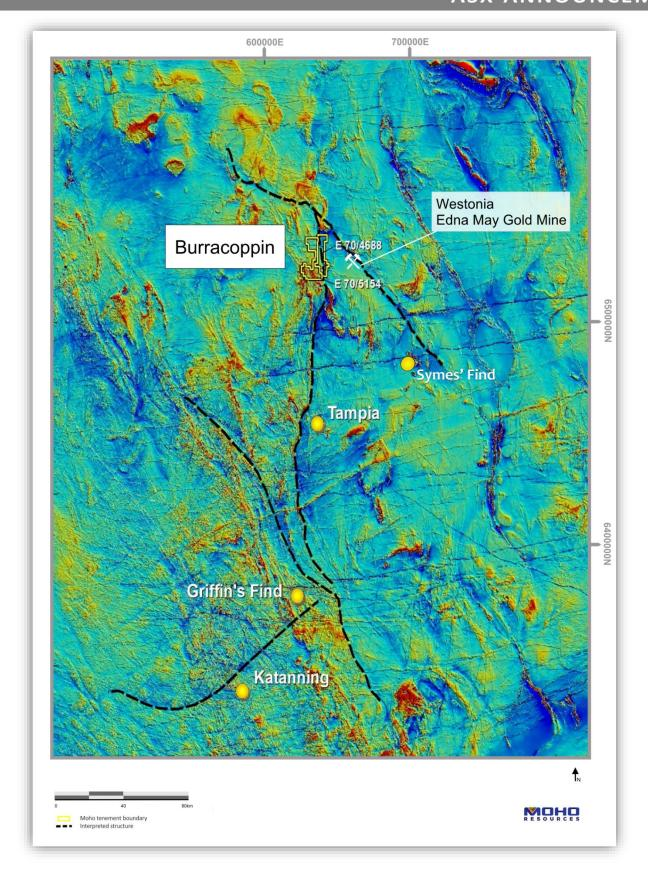


Figure 1: Location of Burracoppin gold project to Southwest Terrane gold deposits, interpreted Tampia shear zone and Edna May gold mine



Moho Resources Ltd (ASX:MOH) (Moho or Company) is pleased to announce assay results from the remaining 434 auger holes from Moho's maiden auger drilling program in an area south of the Crossroads gold anomaly at Burracoppin (Figure 1).

The program comprised 814 shallow auger holes to test aeromagnetic and gravity targets plus gold in soil anomalies within E70/4688 with the northern results reported on 16 September 2019. The program focused on a number of exploration targets which the Company had previously identified within the Tampia Structural Corridor of the Southwestern Terrane (Figure 2).

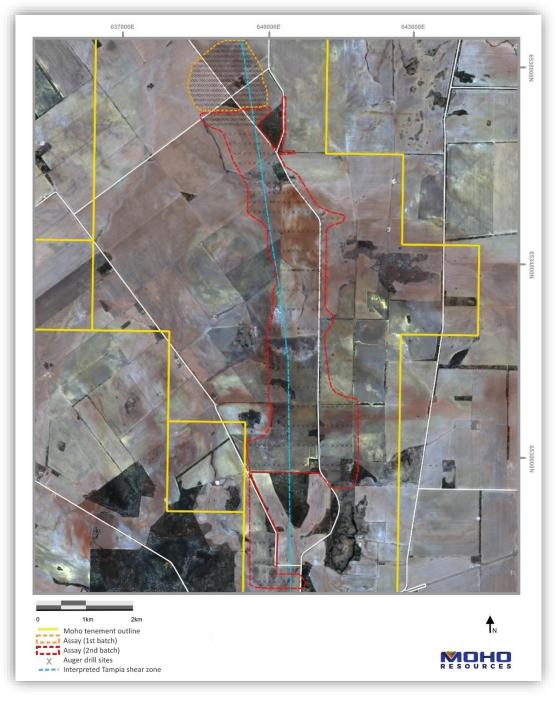


Figure 2: Burracoppin soil auger locations



Re-examination of the assays at Crossroads confirmed an error in the initial merging of assay results and auger hole coordinates that resulted in an erroneous map of the distribution of anomalous geochemical assay results as shown in Moho's ASX release on 16 September 2019. The now correctly merged datasets have produced a more coherent and clearer map of the distribution of the anomalies as show in Figure 4. The coincidence of Au and As gives Moho greater confidence in the significance of the anomaly.

New Southern Gold Anomaly ("Golden Hind")

Results from the southern part of the survey area highlights a new coherent linear >25 ppb gold anomaly within E70/4688, henceforth named the Golden Hind anomaly (Figure 3). The target was a pronounced aeromagnetic low, suggesting an area of magnetite destruction (a potential sign of a mineralising system) along the interpreted Tampia shear zone. The gold anomaly at the >25 ppb level is approximately 1.0 km long trending N-S by 0.1 km E-W and is open to the north and west. Moho considers coherent values above 25 ppb Au to be anomalous and above 75 ppb Au as highly anomalous (Figure 3).

The area is also characterised by a coincident Ni-Cu anomaly that coincides with a thin mafic granulite that can be seen from rock float in the paddocks. The Au anomaly is either in the granulite or on the contact with the granite to the west, with some milky quartz found in the area.

Air Core (AC) Drilling of Crossroads Gold Anomaly

Moho plans to undertake reconnaissance air core drilling across the Crossroads gold anomaly as soon as a new Program of Works (POW) has been approved by DMIRS. It is anticipated that this work will be undertaken between late November 2019 and February 2020 and comprise approximately 30 drill holes.

New Auger Drilling POW Approved

A new POW has now been approved for a further 719 follow-up auger holes to the north, east and west of the currently defined >25 ppb Au anomaly at the Crossroads prospect. It is anticipated this work will commence in mid-November once crops are harvested in relevant paddocks and results from the recent orientation soil sampling have been received and reviewed.



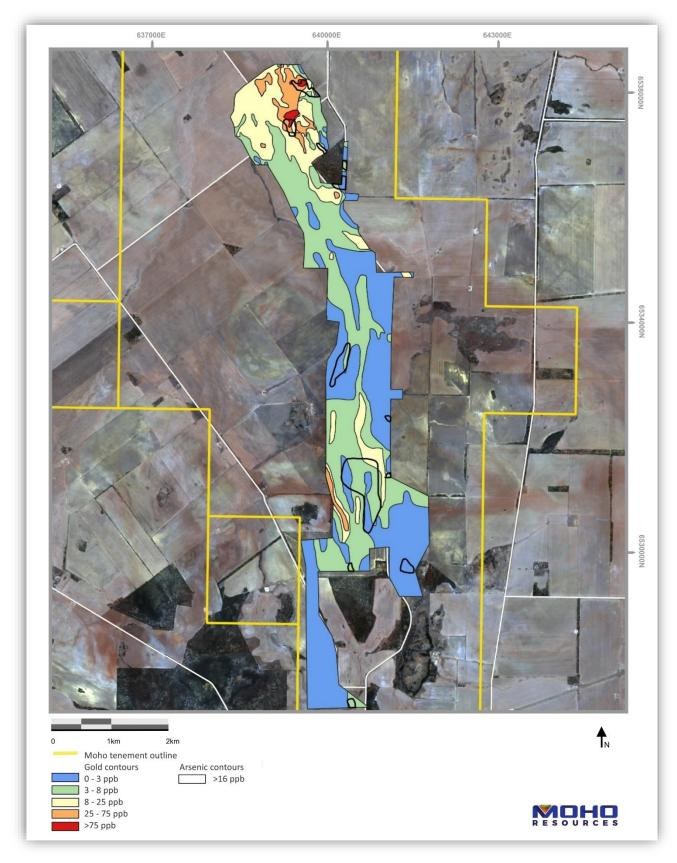


Figure 3: Auger gold in soil anomalies at Burracoppin gold project



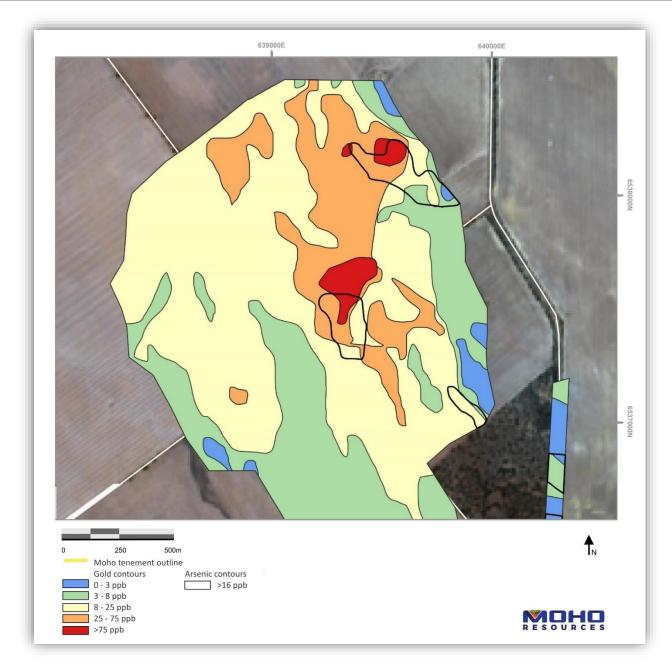


Figure 4: Revised gold soil anomaly with >16ppm arsenic contour overlaid, Crossroads prospect, Burracoppin gold project

Data Review by Consultant Geochemist

Consultant geochemist Richard Carver has examined the auger assay data and highlighted five NE-SW 'structural or domain breaks' in the various elements examined (Figure 5). Several of these structures are evident in geophysical datasets although some datasets are not detailed enough to provide confirmation.



Break 1 appears to relate to a controlling structure or fault offset between the two highest gold anomalies at Crossroads while Breaks 4 and 5 clearly define a different geochemical domain (Figures 5 and 6). Overall, there is an association between the best gold anomalies and auger geochemistry element grouping of Cr, Zr, As, Bi, Th, V and Fe.

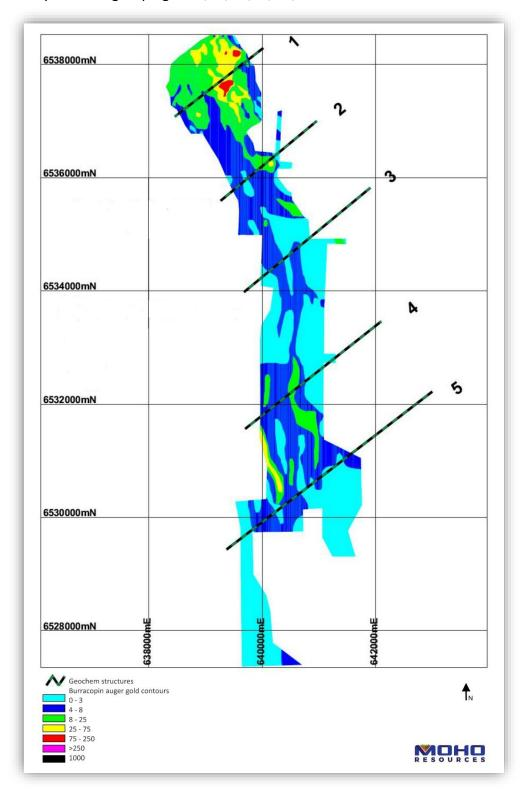


Figure 5: Gold contours, auger drilling E70/4688 (after Carver, 2019)



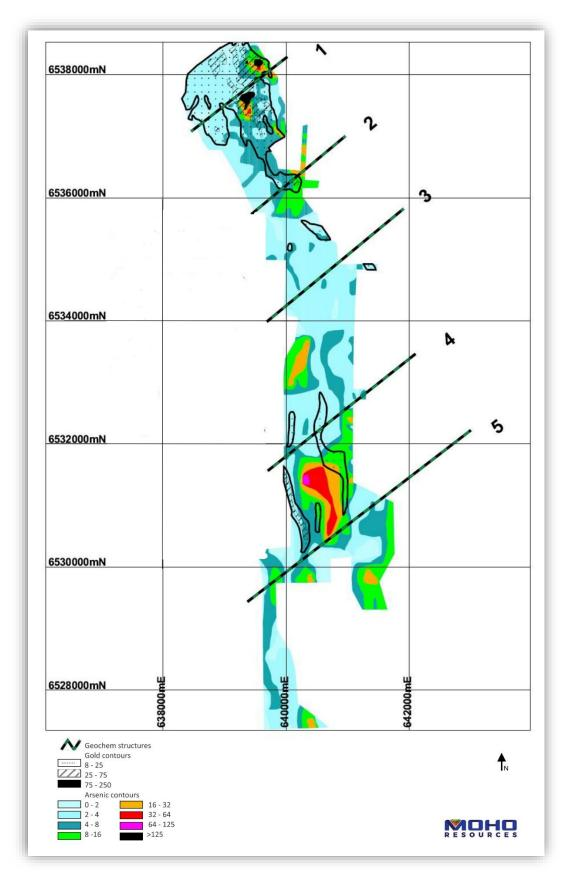


Figure 6: Arsenic contours, auger drilling with gold overlay E70/4688 (after Carver 2019)

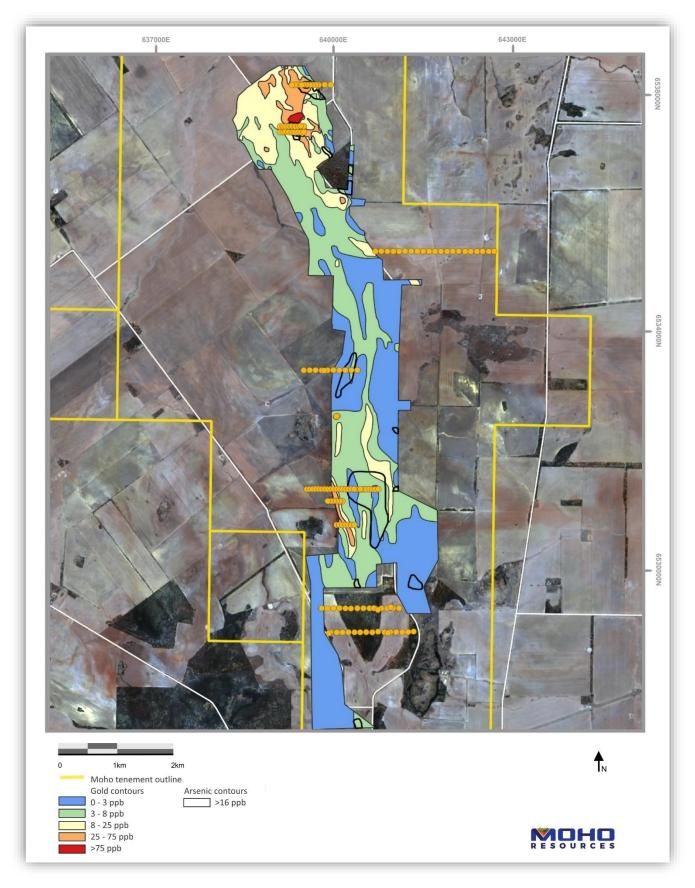


Figure 7: Location of orientation soil samples



Check assaying

Of the 380 results assayed by Bureau Veritas (BV) and reported on 16 September 2019, 104 samples were sent to SGS for re-assaying to confirm the tenor of the original gold anomaly. Both original results and check batches were analysed by Aqua Regia digest with ICPMS finish. Examination of the check assays by Richard Carver has shown a near perfect correlation between the datasets although a difference in digest strength was noted.

Liberation of more difficult elements such as Zr, Al, Mg and Ti was superior with the stronger SGS digest. The BV digest was better for gold as its lower detection limit better discriminates lower gold results in the 0-10 ppb range from higher results in this range.

Regolith Assessment and Orientation Soil Sampling Program by Consultant Geochemist

Following the initial batch of auger sampling results, Moho initiated a program of regolith assessment and orientation soil sampling across the anomalies (Figure 7). A total of 147 orientation surface soil samples were collected, sieved to <177 micron and submitted for Aqua Regia analysis at BV Perth. Assay results from this work are anticipated in late October 2019.

The preliminary conclusion after this site assessment is the regolith appears to be largely residual and potentially suitable for soil sampling. Once the assays and regolith assessment have been received and reviewed, a decision will be made on the soil sampling.

If the regolith is deemed suitable for soil sampling it could expedite exploration programs as no POW is required for this type of non-ground disturbing work and soil sampling is faster than auger sampling.

Next Steps:

- Plan aircore drill program and submit POW to test Crossroads anomaly (Q4 2019 Q1 2010);
- Undertake auger drilling N, E and W of Crossroads gold anomaly (Q4 2019);
- Receive and evaluate orientation soil sample results and compare with auger assay results (late October 2019);
- Undertake soil sampling (subject to outcome of orientation program) or further auger drilling over Golden Hind anomaly;
- Start gravity surveying across recently granted E70/5154 with possible infill at Crossroads prospect (late October 2019);
- Start detailed 100m line spaced aeromagnetic survey on E70/5154 and part of E70/4688 (currently flown at 400m line spacing) to assist mapping of geology and structures; and
- Undertake roadside reconnaissance soil sampling in other areas within the project tenements.



REFERENCES

Carver, R., GCXplore, 2019. Burracoppin Auger Interpretation, Internal Consultant Report, September 2019.

Carver, R., GCXplore, 2019. Burracoppin Auger Interpretation of SGS Check Assays on 104 Samples, Internal Consultant Report, October 2019

Moho's Interest in the Burracoppin Project Tenements

E70/5154:

Moho owns 100% interest in this tenement.

E70/4688:

Moho is in a farm-in joint venture agreement with Independence Group NL (ASX:IGO) earning up to a 70% interest in E70/4688 by spending \$450,000 on exploration activities on the tenement by 6 November 2020.

COMPETENT PERSON'S STATEMENT

The information in this announcement that relates to Exploration Results is based on information and supporting documentation compiled by Mr Bob Affleck, who is a Competent Person and Registered Practicing Geoscientist (R.P.Geo) in the field of Mineral Exploration with the Australian Institute of Geoscientists (AIG) and Mr Richard Carver, director of GCXplore Pty Ltd, who is a geochemical consultant to Moho and a Competent Person of the AIG. Mr Affleck is a full-time employee and Exploration Manager of Moho Resources Ltd.

Mr Affleck and Mr Carver have sufficient experience relevant to the style of mineralisation under consideration and to the activity which is being undertaking to qualify as Competent Persons as defined in the 2012 edition of the "Australasian Code for Reporting of Exploration Results, Mineral Resources and Ore Reserves". Mr Affleck and Mr Carver consent to the inclusion in this announcement of the matters based on this information in the form and context in which it appears.

JORC Code, 2012 Edition – Table 1: Burracoppin Gold Project

Section 1 Sampling Techniques and Data (Criteria in this section apply to all succeeding sections.)

Criteria	JORC Code explanation	Commentary
Sampling techniques	 Nature and quality of sampling (eg cut channels, random chips, or specific specialized industry standard measurement tools appropriate to the minerals under investigation, such as down hole gamma sondes, or handheld XRF instruments, etc). These examples should not be taken as limiting the broad meaning of sampling. Include reference to measures taken to ensure sample representivity and the appropriate calibration of any measurement tools or systems used. Aspects of the determination of mineralisation that are Material to the Public Report. In cases where 'industry standard' work has been done this would be relatively simple (eg 'reverse circulation drilling was used to obtain 1 m samples from which 3 kg was pulverised to produce a 30 g charge for fire assay'). In other cases more explanation may be required, such as where there is coarse gold that has inherent sampling problems. Unusual commodities or mineralisation types (eg submarine nodules) may warrant disclosure of detailed information. 	 Auger drilling has been employed in the collection of BOH soil samples. The hole is drilled to a depth of 1.2m in an attempt to reach ground that is undisturbed by modern agricultural practices and within the B soil horizon. Orientation soil samples were taken from 10 cm below surface and sieved to <177 micron. Bottom of hole samples were collected from a depth of 1.2m and placed into prelabelled geochemical sample bags before being submitted to the laboratory. The auger samples were digested using an Aqua Regia digest. Au was determined by ICP-MS and all other 60 elements were determined by ICP-AES or ICP-MS for lower detection levels. Check assaying by SGS used Aqua Regia digest and ICP-MS and ICP-AES finish (element specific).
Drilling techniques	 Drill type (eg core, reverse circulation, open-hole hammer, rotary air blast, auger, Bangka, sonic, etc) and details (eg core diameter, triple or standard tube, depth of diamond tails, face-sampling bit or other type, whether core is oriented and if so, by what method, etc). 	 A custom auger rig was used to drill a 3.5" hole to 1.2m depth. The bottom of hole sample was collected from the rods where possible or from the top of the sample spoils cone at the surface.
Drill sample recovery	 Method of recording and assessing core and chip sample recoveries and results assessed. Measures taken to maximise sample recovery and ensure representative nature of the samples. Whether a relationship exists between sample recovery and grade and whether sample bias may have occurred due to preferential loss/gain of fine/coarse material. 	 Recovery was not assessed as it is not material to the style of sample collected. Not applicable. Not applicable.
Logging	 Whether core and chip samples have been geologically and geotechnically logged to a level of detail to support appropriate Mineral Resource estimation, mining studies and metallurgical studies. Whether logging is qualitative or quantitative in nature. Core (or costean, channel, etc) photography. The total length and percentage of the relevant intersections logged. 	 All soil samples were tested for acid (HCI) reactivity and colour recorded. Logging of soil samples was qualitative, based on the subjective observations of the auger crew. Only samples collected from the bottom of the hole were logged. Field notes were recorded for most surface soil samples

Criteria	JORC Code explanation	Commentary
Sub-sampling technique and sample preparation		 Not applicable. Auger samples can be considered as grab or scoop samples collected from the bottom of hole. Moisture content was not recorded. Auger sampling is an initial geochemical reconnaissance technique and the quality of samples collected is viewed as being appropriate. Certified Reference Material (CRM) standards were inserted at regular intervals in the sample process. Duplicates were taken in the field and by the labs, which also inserted their own standards and blanks. Auger sampling is an industry standard technique utilised in first pass geochemical sampling over suitable regolith landform regions. Sample sizes are considered appropriate for the technique.
Quality of assay data an laboratory tests	of the assaying and laboratory procedures used and whether the technique is considered partial or total. • For geophysical tools, spectrometers, handheld XRF instruments, etc, the parameters used in determining the analysis including instrument make and model, reading times, calibrations factors applied and their derivation, etc. • Nature of quality control procedures adopted (eg standards, blanks, duplicates, external laboratory checks) and whether acceptable levels of accuracy (ie lack of bias) and precision have been established.	 All samples were dried and pulverised to collect a fines sample for assay. The samples were assayed by Bureau Veritas Perth using a broad multi-element suite, using an aqua regia digest with either an ICP-AES or ICP-MS finish. Aqua Regia is a partial digest although it is extremely efficient for extraction of gold. Easily digested elements show good recoveries however others (particularly the refractory oxides and silicates) are poorly extracted. No geophysical instruments were used during the soil sampling. QAQC procedures in the laboratory are in line with industry best practice including the use of CRM's, blanks, duplicate and replicate analyses that were conducted as part of internal laboratory checks. External laboratory checks have not been conducted as they are not deemed material to these results.
Verification of sampling and assaying	 The verification of significant intersections by either independent or alternative company personnel. The use of twinned holes. Documentation of primary data, data entry procedures, data verification, data storage (physical and electronic) protocols. Discuss any adjustment to assay data. 	 Assays from phase 1 auger drilling were checked at SGS Laboratories Perth. Not applicable. Data was collected in the field on printed logging sheets and later transferred into Xcel spreadsheets. The location of holes was validated using 2D GIS software (QGis). Adjustment to Northing & Easting in excel sheet due to human error in transfer from paper to digital.
Location of data points	 Accuracy and quality of surveys used to locate drill holes (collar and down-hole 	 Sample locations were recorded by handheld GPS with ~3-5m accuracy.

Criteria	JORC Code explanation	Commentary
	 surveys), trenches, mine workings and other locations used in Mineral Resource estimation. Specification of the grid system used. Quality and adequacy of topographic control. 	 MGA94 Zone 50 Topographic control was by GPS with ~5-10m accuracy for AHD.
Data spacing and distribution	 Data spacing for reporting of Exploration Results. Whether the data spacing and distribution is sufficient to establish the degree of geological and grade continuity appropriate for the Mineral Resource and Ore Reserve estimation procedure(s) and classifications applied. Whether sample compositing has been applied. 	 The Auger program was completed over areas deemed to have high prospectivity and those of low prospectivity. High prospectivity areas were covered with auger holes spaced on 50m centres (East-West) and lines spaced at 100m (North-South). Low prospectivity areas were covered with auger holes spaced on 100m centres and 200m line spacing. Not applicable as no resource estimates are quoted. Samples have not been composited.
Orientation of data in relation to geological structure	 Whether the orientation of sampling achieves unbiased sampling of possible structures and the extent to which this is known, considering the deposit type. If the relationship between the drilling orientation and the orientation of key mineralised structures is considered to have introduced a sampling bias, this should be assessed and reported if material. 	Not applicable.Not applicable.
Sample security	The measures taken to ensure sample security.	 All samples were collected and transported to the lab in Perth by company and/or contractor personnel. A chain of control was maintained from the field to the lab.
Audits or reviews	 The results of any audits or reviews of sampling techniques and data. 	 Available data has been reviewed by two consultant geochemists before reporting. Internal review by various company personnel has occurred.

Section 2 Reporting of Exploration Results

(Criteria listed in the preceding section also apply to this section.)

Criteria J(ORC Code explanation	Co	ommentary
Mineral tenement a land tenure status	Type, reference name/number, location and ownership including agreements or material issues with third parties such as joint ventures, partnerships, overriding royalties, native title interests, historical sites, wilderness or national park and environmental settings. The security of the tenure held at the time of reporting along with any known impediments to obtaining a licence to operate in the area.	•	The Burracoppin project consists of E70/4688 and E70/5154, covering a total of 97 blocks, approximately 286 km². E70/4688 is owned 100% by Independence Newsearch Pty Ltd, a fully owned subsidiary of Independence Group Ltd (IGO). In November 2015, Moho signed an agreement with IGO to earn up to a 70% interest by farming into tenement E70/4688. E70/5154 is owned 100% by Moho. All tenements are located on privately owned agricultural land. Land access and compensation agreements have been signed and access approved by land owners for the various lots covered by the auger drilling program. An ILUA has been signed with the Ballardong People. No other known impediments.
Exploration done to other parties	Acknowledgment and appraisal of exploration by other parties.	•	Scant historical exploration has been completed within the area covered by Moho's tenements. Much of the work focused on the Westonia greenstone belt to the east. Companies working in the area include: Valiant Consolidated Ltd 1981 BHP 1987 Aurex 1986-1988 Astro Mining N.L. 1997 Cambrian Resources 1997 Enterprise Metals 2010-2013 Independence Group 2014
Geology	Deposit type, geological setting and style of mineralisation.	•	Metamorphosed orogenic gold deposits of the Southwest Terrane of the Yilgarn Craton. High grade metamorphosed greenstone sequences have been targeted for their gold potential with success at Griffins Find, Katanning and Tampia. The gold mineralisation at Tampia is hosted in mafic gneiss bedrock and is associated with a bullseye gravity anomaly. The Tampia Hill gold mineralisation is associated with non-magnetic pyrrhotite, arsenopyrite, chalcopyrite and rare pyrite. The Burracoppin project is underlain by Archaean granite and greenstone that were metamorphosed to amphibolite and granulite facies grade. Moho has recognised key elements from exploration within the Southwest Terrane, and particularly around Tampia, that may assist in the exploration for gold at Burracoppin.
Drill hole Informati •	A summary of all information material to the understanding of the exploration results including a tabulation of the following information for all Material drill holes: o easting and northing of the drill hole collar olevation or RL (Reduced Level – elevation above sea	•	The contractor, Gyro Australia, provided a 4-wheel ute mounted auger drill rig to drill to a depth of 1.2m. The rig was fitted with a 3.5" earth auger. Samples were collected by hand directly from the auger or from the spoils pile on the rim of the auger drill hole. The Holes were spaced on 50m centres (East-West) and lines spaced at 100m (North-South) in areas deemed to be high priority and in low priority areas the spacing was increased to 100m centres and 200m line spacing. All drill holes were plotted in 2D GIS software (QGis) and exported as a .GPX file to be used by the contractor was inspected by

• The equipment provided by the contractor was inspected by

the geologist prior to commencement of the program and

elevation above sea

level in metres) of the

Criteria	JORC Code explanation	Commentary
	drill hole collar dip and azimuth of the hole down hole length and interception depth hole length. If the exclusion of this information is justified on the basis that the information is not Material and this exclusion does not detract from the understanding of the report, the Competent Person should clearly explain why this is the case.	 was deemed to be well maintained, safe and fit for purpose. Samples were collected in Geochem sample envelopes and correlating sample and drill hole numbers recorded. Certified reference materials were inserted at regular intervals into the sample stream (1:50 ratio). All samples underwent Aqua Regia analysis to determine elemental composition.
Data aggregation methods	 In reporting Exploration Results, weighting averaging techniques, maximum and/or minimum grade truncations (eg cutting of high grades) and cut-off grades are usually Material and should be stated. Where aggregate intercepts incorporate short lengths of high grade results and longer lengths of low grade results, the procedure used for such aggregation should be stated and some typical examples of such aggregations should be shown in detail. The assumptions used for any reporting of metal equivalent values should be clearly stated. 	 No averaging or cut offs have been applied to the data. Not applicable. No metal equivalents have been reported.
Relationship betwee mineralisation wide and intercept length	These relationships are particularly important in	 Not applicable. Not applicable. Not applicable.
Diagrams	 Appropriate maps and sections (with scales) and tabulations of 	Refer to diagrams within this release and in ASX release MOH: "Successful Auger drilling confirms strong gold

Criteria	JORC Code explanation	Commentary
	intercepts should be included for any significant discovery being reported These should include, but not be limited to a plan view of drill hole collar locations and appropriate sectional views.	anomaly at Burracoppin" 16 September 2019.
Balanced reporting	 Where comprehensive reporting of all Exploration Results is not practicable, representative reporting of both low and high grades and/or widths should be practiced to avoid misleading reporting of Exploration Results. 	All recent auger sample results available at the time of this release have been reported and results are representative of the medium sampled in this area.
Other substantive exploration data	Other exploration data, if meaningful and material, should be reported including (but not limited to): geological observations; geophysical survey results; geochemical survey results; bulk samples – size and method of treatment; metallurgical test results; bulk density, groundwater, geotechnical and rock characteristics; potential deleterious or contaminating substances.	Soil sampling, magnetic and gravity data have been used to assist the interpretation of the target areas. A gravity survey, undertaken at approximately 400m intervals along fence lines in paddocks and roads was completed to map the distribution and extent of potential host rocks for gold mineralisation. Explaurum (ASX release dated 2 February 2016) has noted that at Tampia detailed gravity data maps the distribution of mafic gneiss with the gravity highs (denser mafic gneiss) having a strong spatial association with gold in soil geochemical anomalies.
Further work	 The nature and scale of planned further work (eg tests for lateral extensions or depth extensions or large-scale step-out drilling). Diagrams clearly highlighting the areas of possible extensions, including the main geological interpretations and future drilling areas, provided this information is not commercially sensitive. 	 Follow up auger geochemical sampling to clarify and extend areas of any anomalism. Further gravity surveying to be extended to E70/5154. Refer to diagrams in the Moho Resources Ltd Prospectus. https://www.mohoresources.com.au/prospectus



About Moho Resources Ltd



MAP OF MOHO'S PROJECT AREAS

Since listing on 7th November 2018 Moho has aggressively undertaken extensive multi-faceted exploration programs across all three its highly prospective projects at Empress Springs, Silver Swan North and Burracoppin (including several RC and AC drill programs). As a result Moho's technical team have made significant initial discoveries and built a foundation for the company to accelerate its exploration to major discovery.

The company has established a clear diversified dual commodity Gold and Nickel exploration focus with a firm belief in the fundamentals of these commodities and their growth potential.

Moho's Board is chaired by Mr Terry Streeter, a well-known and highly successful West Australian businessman with extensive experience in funding and overseeing exploration and mining companies, including Jubilee Mines NL, Western Areas NL and Midas Resources Ltd.

Moho has a strong and experienced Board lead by geoscientist Shane Sadleir as Managing Director, Commercial Director Ralph Winter and Adrian Larking, lawyer and geologist, as Non-Executive Director.

Highly experienced geologists Bob Affleck (Exploration Manager) and Max Nind (Principal Geologist) are supported by leading industry consultant geophysicist Kim Frankcombe (ExploreGeo Pty Ltd) and experienced consultant geochemists Richard Carver (GCXplore Pty Ltd) and Dr Carl Brauhart (CSA Global Pty Ltd).

Moho's geophysical programs and processing and analysis of the results are supervised by Kim Frankcombe who is a geologist and geophysicist with 40 years' experience in mineral exploration. He has worked for major mining companies, service companies and for over 20 years as an independent geophysical consultant.

For further information please contact:

Shane Sadleir, Managing Director

T: +61 411 704 498

E: shane@mohoresources.com.au

Ralph Winter, Commercial Director

T: +61 435 336 538

E: ralph@mohoresources.com.au